
# Fueling High Caliber Careers OSGeo & Open Source

Tyler Mitchell 1-May-2008

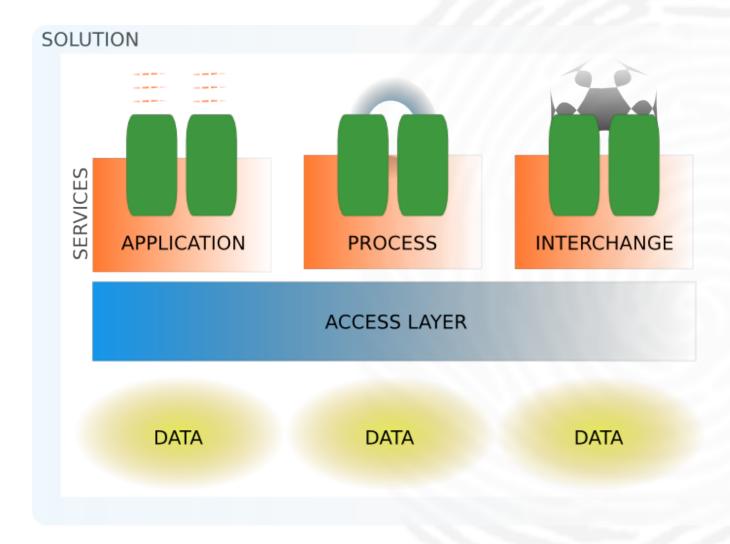
#### Personal Introduction

- Geographer
- GIS Professional
- Author, Web Mapping Illustrated
- Open Source Geospatial Foundation (OSGeo) Executive Director
   & Charter Member





#### Software Stack



#### OSGeo Open Source Project Stack

Metadata Web Desktop GeoNetwork Mapbender **GRASS GIS** MapBuilder **Processing API** gvSIG MapGuide **GEOS** MapServer OpenLayers OSSIM Quantum GIS Data Access APIs FDO - GDAL/OGR - Geotools

Free Geodata

#### **Project Stats**

- From ohloh.net
- Missing gvSIG and deegree

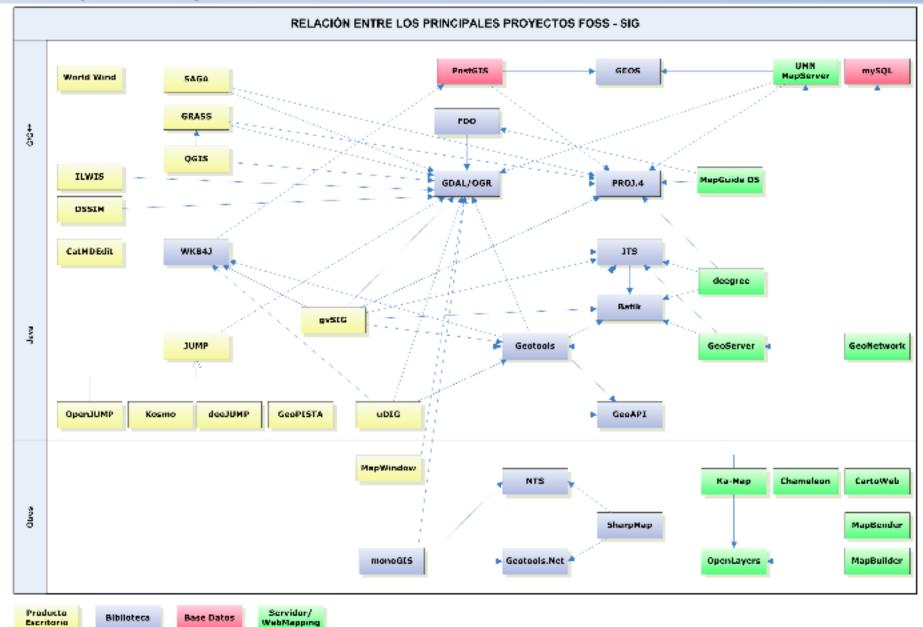
#### Replacement Cost of your Stack

This calculator estimates how much it would cost to hire a team to write each project from scratch. The cost is the sum of each project cost. More »

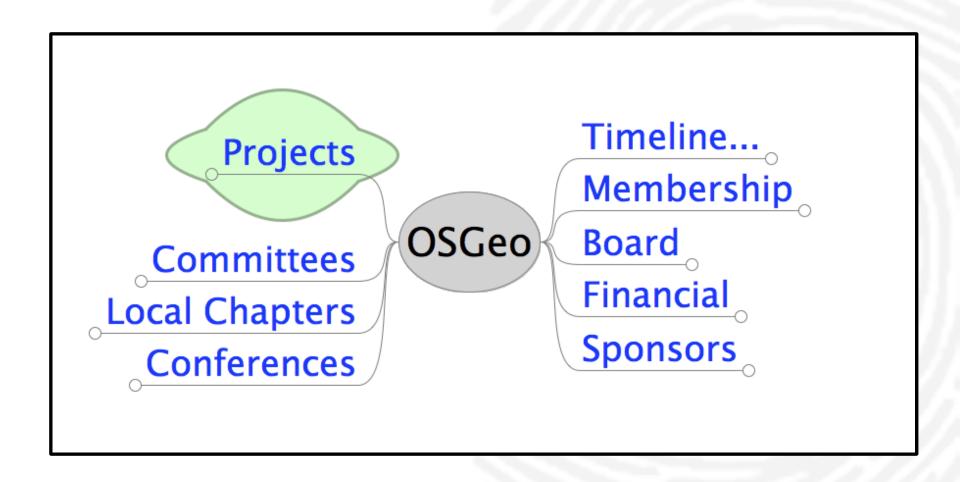
Include	Markup And Code 💠
Codebase	5,450,649
Projects	14
Contributors	200
Effort (est.)	1474 Person Years
Avg. Salary	\$ 55000 year
	\$ 81,072,382

\*http://www.ohloh.net/stacks/151/report

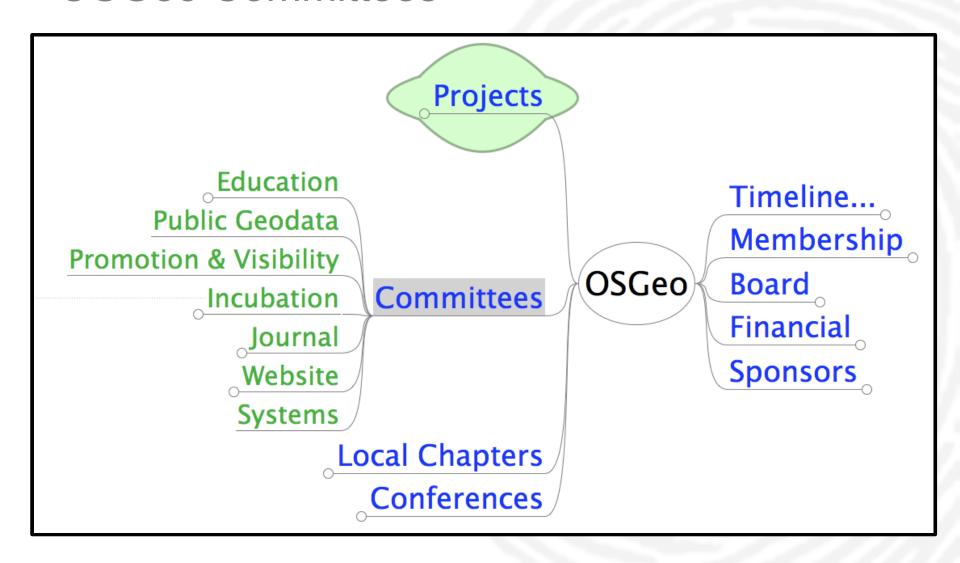




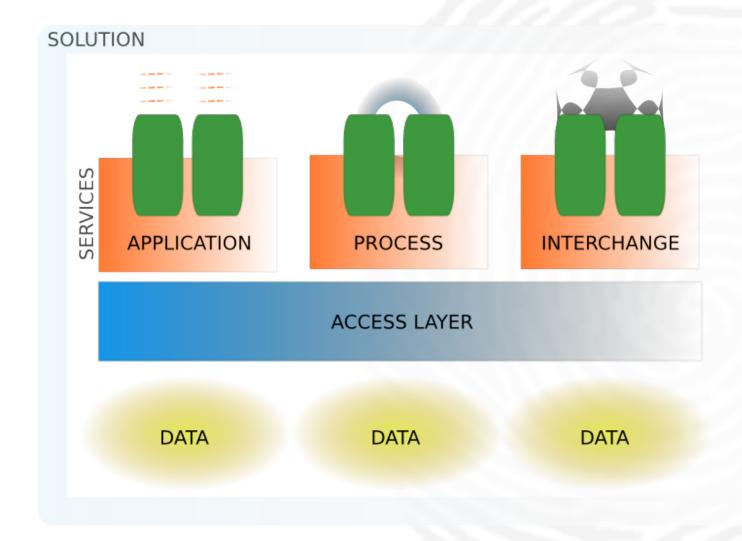
#### **OSGeo Organisation**



#### **OSGeo Committees**



#### Behind The Stack




## What Holds Your Project Together?



#### Human Role

- Collect / maintain data
- Transport info.
- Build apps
- Implementing standards
- Users

Critical role but easily overlooked

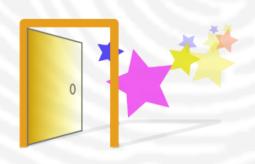


### **Project Success & Quality**

- Quality depends on capability
  - Limited by your abilities & staff
  - Breadth of skills/experience required
- Need agility and an eye to the future
  - standards
  - platforms
  - data issues
  - what's next?

## Help Wanted





#### Why Open Source Helps

#### **Employers**

- Broaden your project possibilities
- Diversify technology dependencies
- Encourage enthusiasm from communities
- Invest in your team keep them/find them
- Flexibility as a perk

#### Why Open Source Helps

#### **Employees**

- Build skills of interest at home, school
- Learn on the job
- Develop a lifelong professional toolkit
- Make your skills portable e.g. from job-to-job
- Show you are keen

#### Beyond Open Source

- Open standards (OGC)
- Complex architectures db, geo, web...
- Platform independence
- Future reliability / re-use
- Black box suspicion "more than one way"

#### Being In-Demand

- Broaden skills
- Diversify projects
- Be flexible
- Know standards
- Invest in others while building capacity
- Build projects with less lock-in

#### Tools for the Future

- Databases
- Geospatial analysis
- Mapping
- Operating systems
- Web hosting
- Web services
- Communication technology
- ...?

#### Conclusion

- Be in demand
  - Skilled help hard to find
  - Diverse skills are invaluable
- Build the skills and team for the future
- Mixing in open source can help

#### Looking Ahead

- High quality information management
- Powerful SDI's
- Meeting standards requirements

Impossible without good staff and tools

#### **Sustaining Sponsors**

## **Autodesk**

Supporting Sponsors





#### Associate Sponsors











#### Contact

Tyler Mitchell, OSGeo tmitchell@osgeo.org http://osgeo.org +1-250-303-1831

OSGeo UK Chapter Meeting to Follow

See you at **FOSS4G 2008**Cape Town, end of September