OSGeo

Enabling Interoperability

True interoperability increases our ability to communicate effectively

deegree Mapbender Web Client MapBuilder – OpenLayers MapFish MapGuide MapServer Web Server Geomajas GeoNetwork GRASS GIS - gvSIG - OSSIM - Quantum GIS Desktop GDAL / OGR (C++, etc) Libraries GeoTools (Java) OSSIM - GEOS FDO (C++) Data Files **PostGIS Database** (Imagery, vector, topography) & Other DB




Tuesday, June 21, 2011


OSGeo


Enabling Interoperability


ability


ability






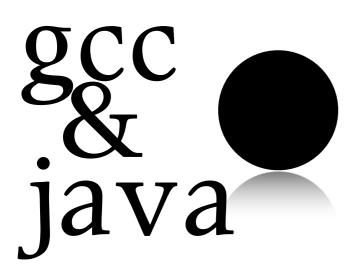





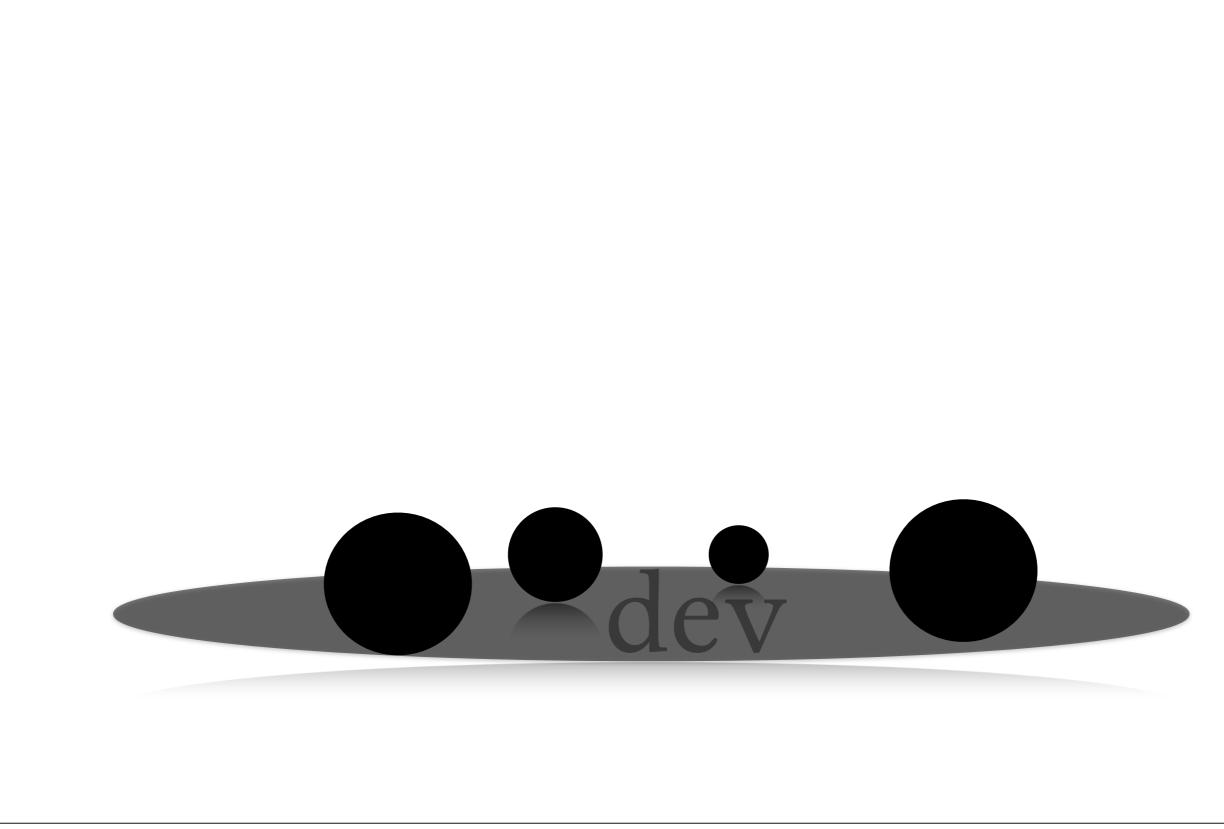



networking







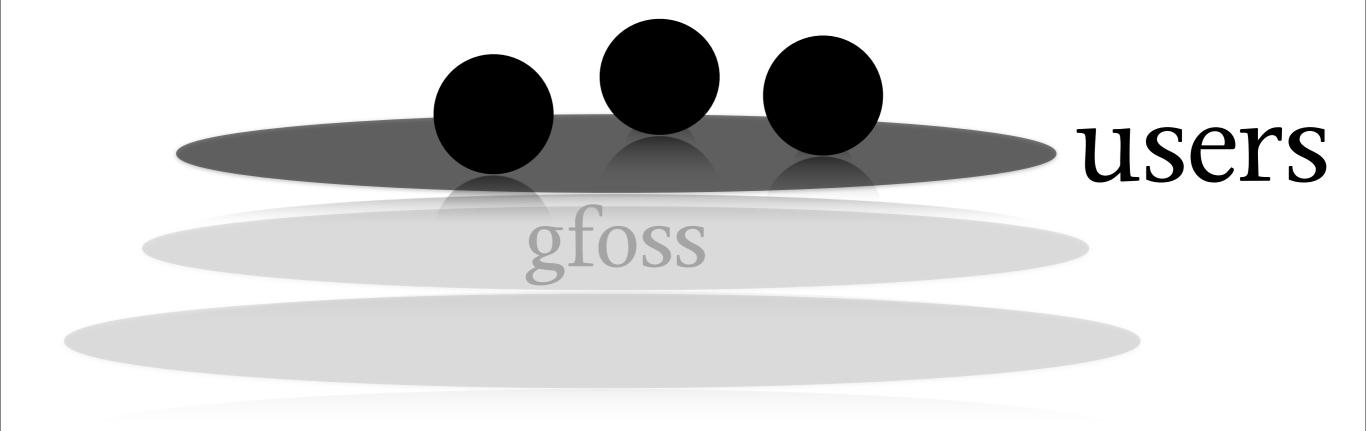




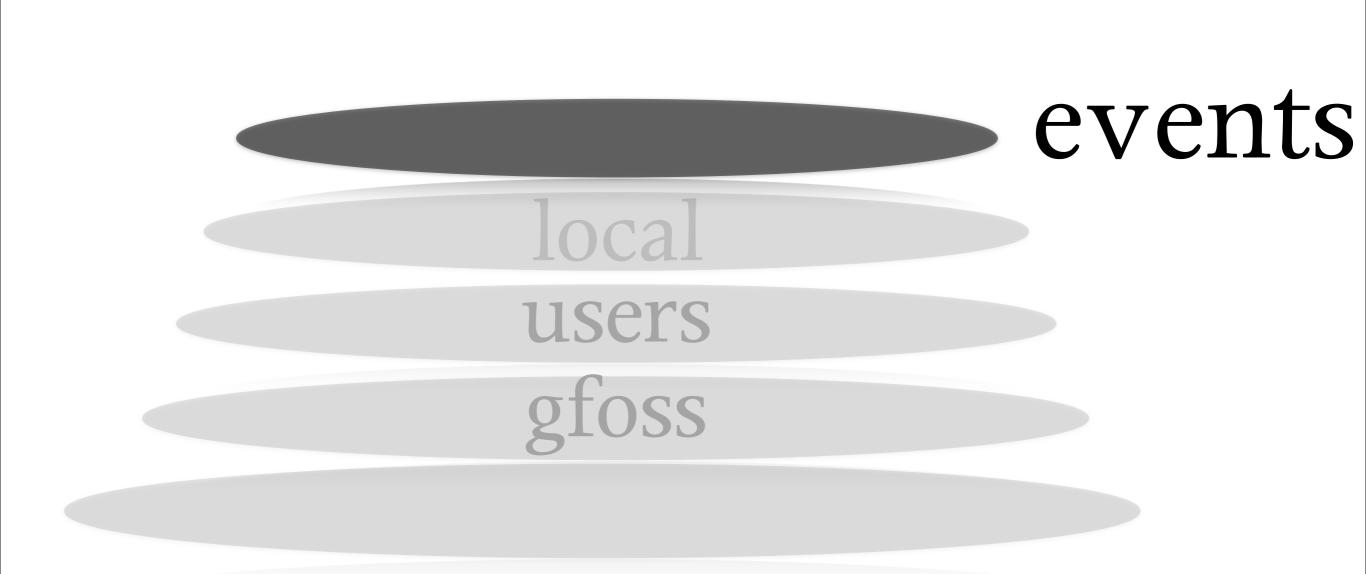












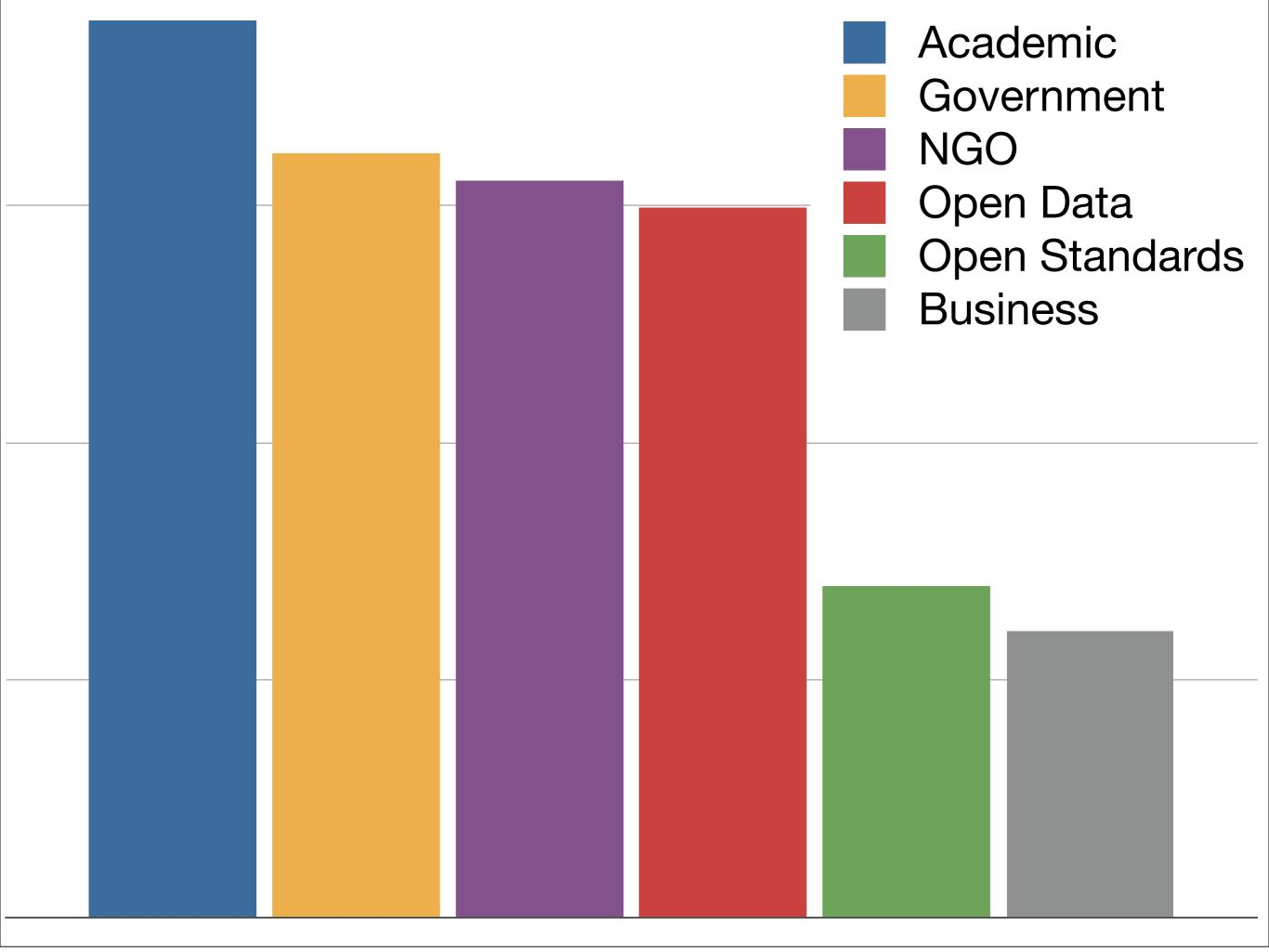
OSGeo today




technical


social








Academia




Government











Inter • ability ability

True interoperability increases our ability to communicate effectively

Next Steps

Beyond Technology

Principal Sponsors

Autodesk

Supporting Sponsors





Associate Sponsors

























TYLER MITCHELL

Executive Director

OSGeo.org

tmitchell@osgeo.org Tel + 1-250-303-1831

