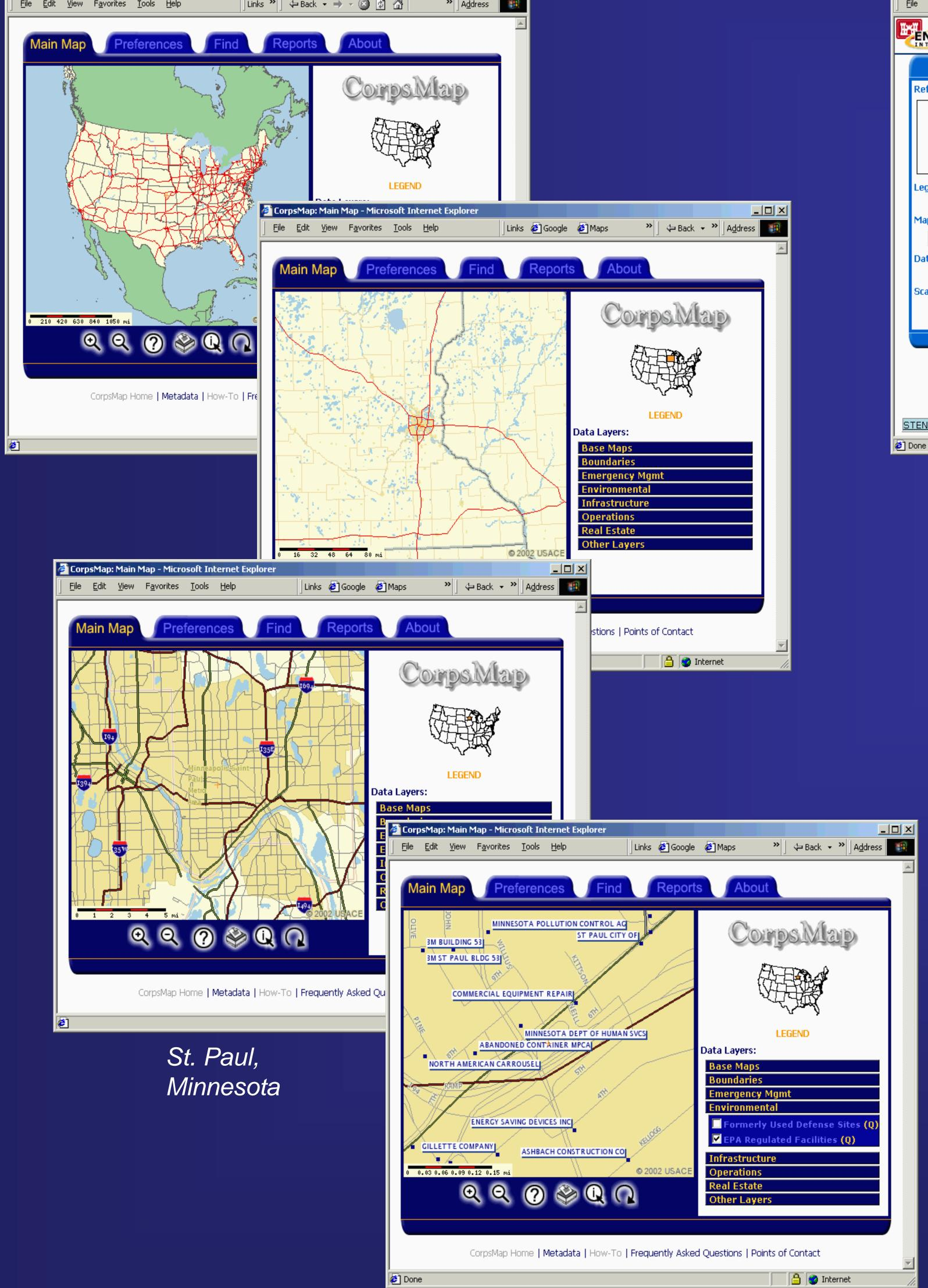


Established Cartography for U.S. Army Corps of Engineers Web-Accessible GIS Applications



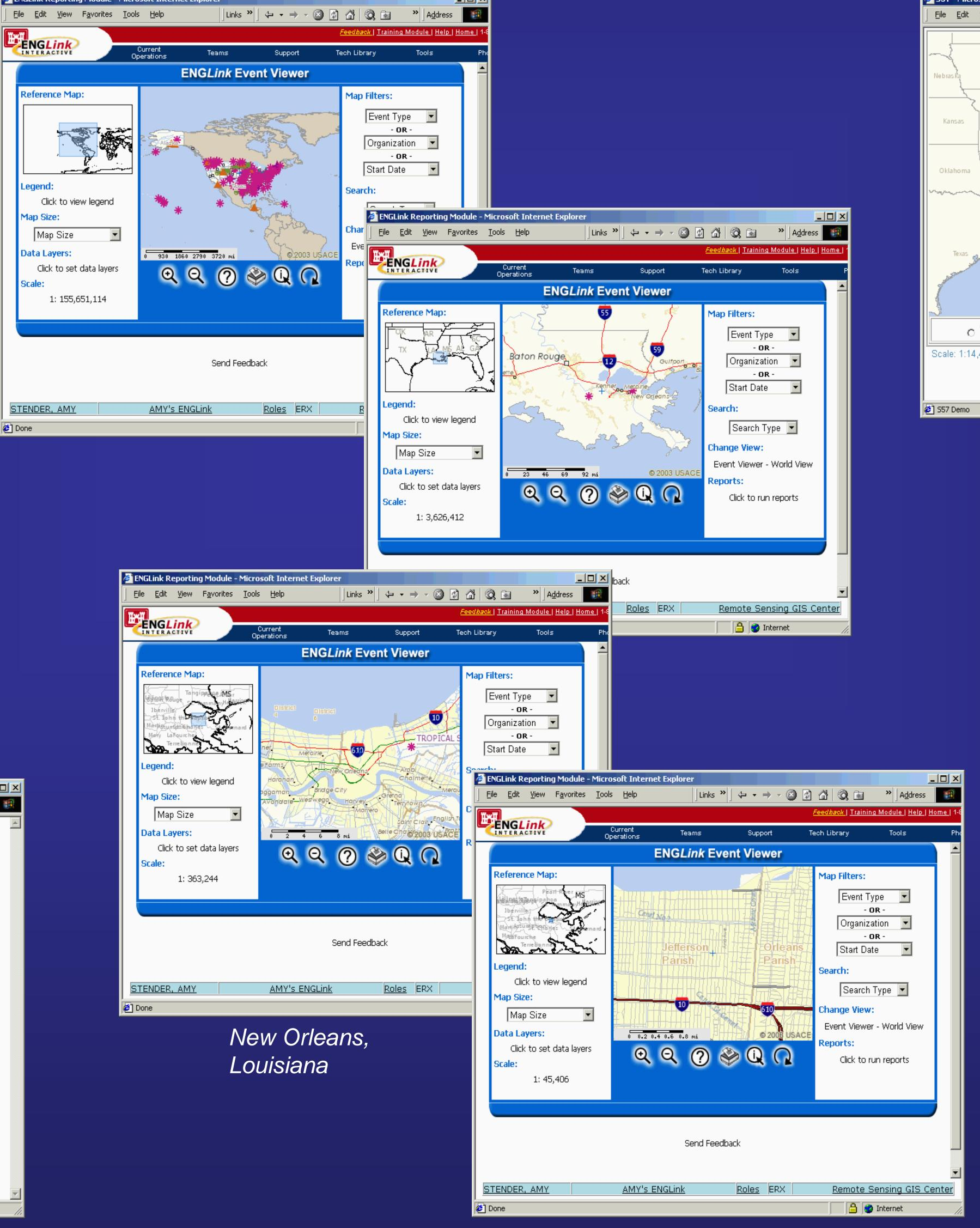
CorpsMap

Seamless Nationwide Data for Corps-wide Application using **GDT 2002** data, loaded as Shapefile, SDE, SDO.



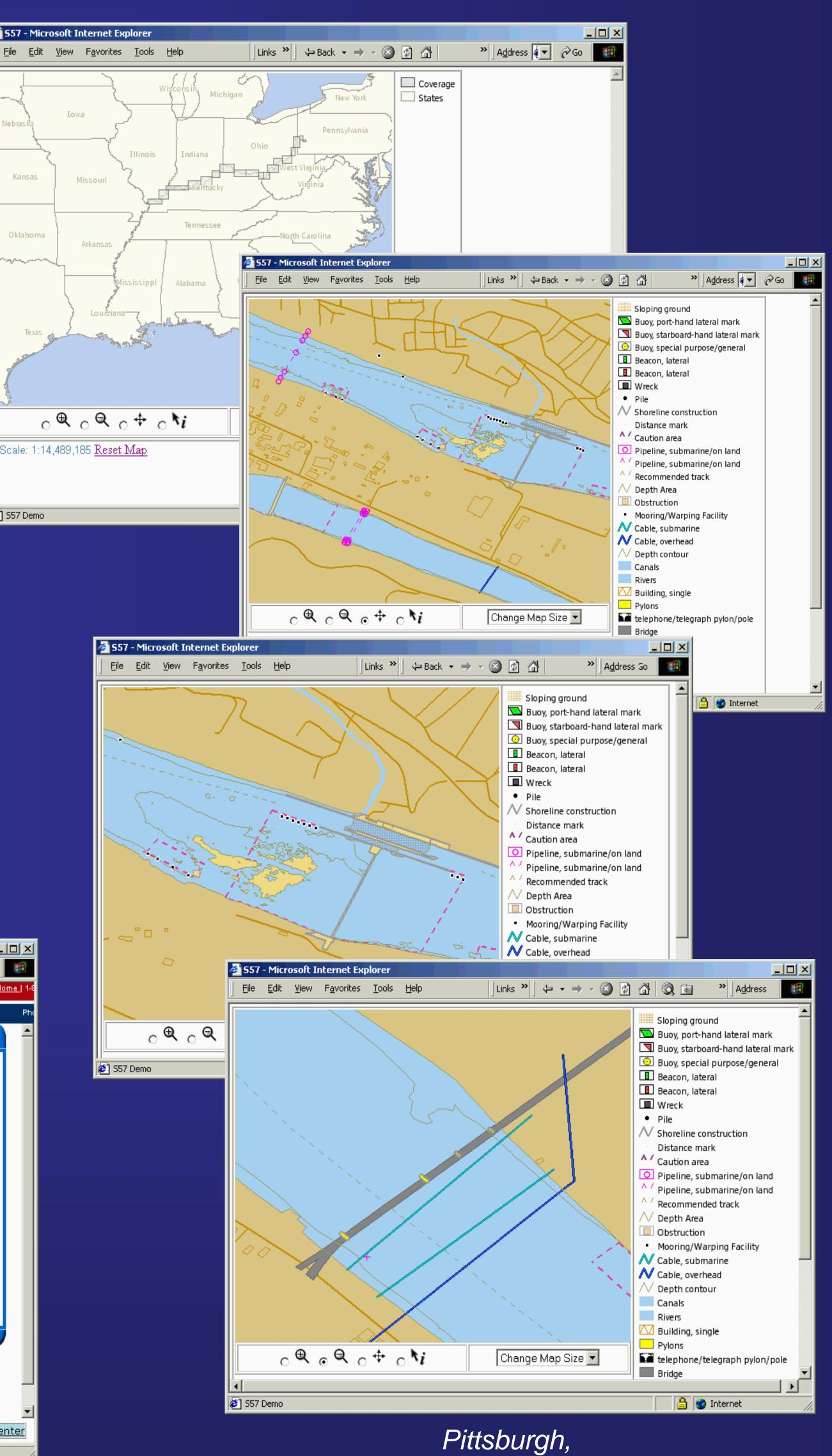
EngLink

Seamless Nationwide Data for Corps-wide Application using **TIGER 2002** data, loaded as Shapefile, SDE, SDO.



S57 Demo

Seamless Data Along the Ohio River for Corps-wide Application using tiled **S57** formatted data and OGR connection.



Pennsylvania